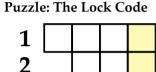
Lower Mill


The place, where the gully flows into Hážovka Stream is also the place where the Lower Mill, also known as the Noble Mill stood. The water from the gulley helped it during low ...

Puzzle: A – fill in what the Lower Mill was re-built to.

Puzzle

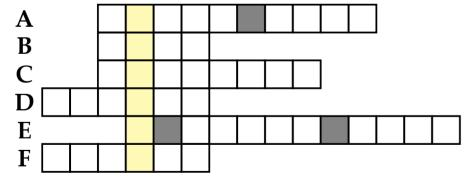
In order to open the treasure box, you will have to decipher the code to the lock and the puzzle to get your reward.







Puzzle: Password



About the Project

The questing project is designed and maintained by the Rožnov pod Radhoštěm Public Library in cooperation with a senior creative group working under the title, "The Town in My Memory" in 2015. In cooperation with the Rožnov pod Radhoštěm Information Centre. It is financially supported by the town of Rožnov pod Radhoštěm.







Questing Rožnov's Gulley



Set off along the trails of the original flow of the Rožnov's Gully and see the city's secluded areas, which you would otherwise miss.

Length of the Trail: 2km, takes approx. 2 hours

What will you need: Paper, pencil and comfortable shoes

Beginning of the Quest: from the intersection by the Eroplan and go towards the Wallachian Open Air Museum. Turn left behind the bridge from the cyclist path towards Lower Bečva before the pedestrian bridge, along the river to the weir.

About the Quest: along the way, you will look for stories and indications at the individual stops, which you will use to fill in the puzzle.

I n case you cannot find any of the stops in place, you can always go to the Turist Information Center, or to the Rožnov pod Radhoštěm Public Library. Their employes will help you.

The Upper Weir

When the gulley was under construction, this site was far beyond the village. There was a weir at this site, which was wooden until the early 20th century. However, it was destroyed by a flood in ...

Puzzle: 1 – fill in the year of the flood.

Where to Go Next: Along the gully all the way to the fence of the Museum to the second information board from the trail, reach behind the board and pull.

The Mill Valley

Only some 750m of the original run has been preserved, of which about 360 meters is now still publicly accessible. Surprisingly enough, it serves the same purpose even in the 21st century but ...

Puzzle: C – fill in which animal no longer lives in the gully.

Where to Go Next: Continue along the fence until you reach the ticket office of the Wallachian Open Air Museum. Lift the PROSTOR PRO KOLA (Czech for BIKE AREA) sign to the left.

Drying House

The building in which today's Wallachian Open Air Museum ticket office can be found has an interesting history closely linked to the gulley. The former Rožnov Mayor, Čeněk Janík had it stopped in the second half of the 19th century ...

Puzzle: F – fill in where the second owner of the weaving mill was from.

Where to Go Next: Continue on towards the intersection, turn left and then turn right into the first street. Look for a white junction box.

Čechova Street

The Rožnov climatic spa was also visited by the Viennese jeweller and his demanding mistress, for whom he bought a house. In order to make it

Puzzle: 2 – fill in the number of Mazáčova Villa.

Where to Go Next: Continue on along the street to the playground on the right hand side. Look for the next quest in the street behind the playground on the railing of apartments house called "Chata Radegast".

The Upper Mill

The first mention of the Upper Mill dates back to 1507. Later, a sawmill was added and both buildings were lined with bricks. The mill was built on a dry land away from any water flow and was thus solely dependent on ...

Puzzle: E – fill in the full czech name of nearby standing pharmacy.

Where to Go Next: Continue on down the street across the intersection and to the left of the yellow building to Na Zahradách Street. Look for the continuation on the house with the red brick siding.

Na Zahradách Street

The houses on the western side of the square had gardens with sheds at the back. Every house had access to the gulley via stairs. The gulley was used for doing laundry and as drinking water for cattle. The calmer areas ...

Puzzle: D – fill in what sometimes fell down from a bridge into gulley.

Where to Go Next: Continue along and look for the next continuation on the

All Saint's Church

There used to be a wooden bridge in the area in front of the Church. Later, the gulley was led through this area underground, via pipeline under Nádražní Street, the area in front of today's Charity and further on behind Fassmann's Villa to the paper mills....

Puzzle: 3 – fill in the year of the plane crash on the Church's garden.

Where to Go Next: Go to the right around the parish office and the Charity across the street to the parking lot and look for a concrete pole on the left with

Pivovarská Street

The city's oldest settlement is found here. It begins at the All Saint's Church. In 1872, chaplain, František Koželuha established the first public library in Rožnov in the neighboring parish office. The no longer existent, Jakšík's farmhouse...

Puzzle: B – fill in what was on the shield of house no. 27 up until not long ago.

Where to Go Next: Continue on down the street. There is a parking lot on the left hand side at the end. The last stop is on the traffic sign by the parking lot.